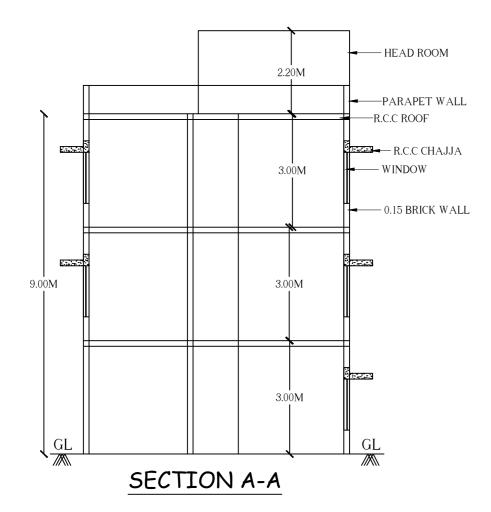


ALTERATIONS TO EXISTING FIRST FLOOR PLAN



LENGTH

1.00

LENGTH

1.20

2.00

Existing | Proposed |

Area

97.52

Built Up Built Up

Area

217.46 119.94

217.46 | 119.94 | 97.52

HEIGHT

2.10

HEIGHT

1.20

1.20

Deductions (Area in | Existing

36.29 16.50

36.29 16.50

NOS

14

NOS

03

35

FAR Area (Sq.mt.)

104.28 | 60.39 |

(Sq.mt.)

104.28

FAR Area

Resi.

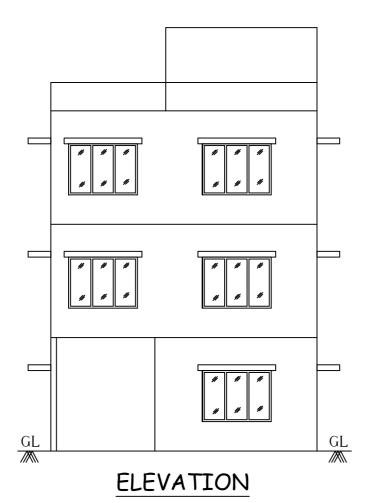
60.39

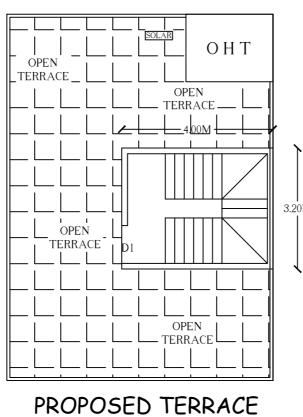
(Sq.mt.)

164.67

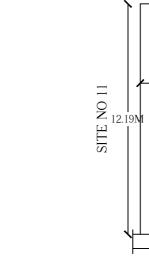
164.67

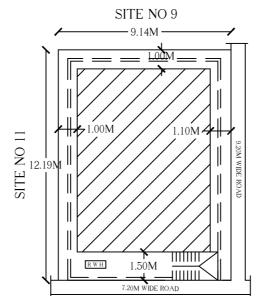
Tnmt (No.)





FLOOR PLAN





SITE PLAN

1:200

| | V//// | 」፟፟፟ | | l | |
|---|----------------|--------------|--|---|--|
| > | 1ST CROSS ROAD | ISTA MAIN RC | | | |
| | KEY PLAN | 1ST A | | | |
| | | | | - | |

| ock USE/SUBUSE Details | | | | | | | |
|------------------------|-------------|--------------|------------------------|----------------------------|--|--|--|
| lock Name | Block Use | Block SubUse | Block Structure | Block Land Use Category | | | |
| (A) | Residential | Residential | Bldg upto 11.5 mt. Ht. | R | | | |

| Block Block | | | |
|----------------|----|-----|--|
| Block | ٠Α | (A) | |

Grand Total:

SCHEDULE OF JOINERY:

SCHEDULE OF JOINERY:

FAR &Tenement Details

Same Bldg

NAME

D1

NAME

W2

W1

Total Built

Up Area

(Sq.mt.)

BLOCK NAME

BLOCK NAME

| Floor Name | Total Built Up Area (Sq.mt.) | Existing Proposed Built Up Built Up Area Area | | Deductions (Area in Sq.mt.) | | Existing FAR Area (Sq.mt.) | Proposed FAR Area (Sq.mt.) | Total FAR Area | Tnmt (No.) |
|--------------------------|------------------------------------|---|----------|-----------------------------|---------|----------------------------------|----------------------------------|-------------------|------------|
| | (Sq.III.) | (Sq.mt.) | (Sq.mt.) | StairCase | Parking | (Sq.III.) | Resi. | (Sq.mt.) | |
| Terrace Floor | 12.80 | 0.00 | 12.80 | 12.80 | 0.00 | 0.00 | 0.00 | 0.00 | 00 |
| Pro - Second Floor | 68.22 | 0.00 | 68.22 | 7.83 | 0.00 | 0.00 | 60.39 | 60.39 | 00 |
| Ext - First Floor | 68.22 | 68.22 | 0.00 | 7.83 | 0.00 | 60.39 | 0.00 | 60.39 | 00 |
| Ext - Ground Floor | 68.22 | 51.72 | 16.50 | 7.83 | 16.50 | 43.89 | 0.00 | 43.89 | 01 |
| Total: | 217.46 | 119.94 | 97.52 | 36.29 | 16.50 | 104.28 | 60.39 | 164.67 | 01 |

Sq.mt.)

(Sq.mt.) (Sq.mt.) StairCase Parking

Required Parking(Table 7a)

| | | | , | | | | | | |
|--|-------|-------------|-------------|----------|-------|-------|------------|-------|-------|
| | Block | Туре | SubUse | Area | Units | | Car | | |
| | Name | ime light | | (Sq.mt.) | Reqd. | Prop. | Reqd./Unit | Reqd. | Prop. |
| | A (A) | Residential | Residential | 50 - 225 | 1 | - | 1 | 1 | 1 |
| | | Total : | | - | - | - | - | 1 | 1 |

Parking Check (Table 7h)

| arking Check (Table Tb) | | | | | | | |
|-------------------------|-----|---------------|----------|---------------|--|--|--|
| Vehicle Type | Re | qd. | Achieved | | | | |
| | No. | Area (Sq.mt.) | No. | Area (Sq.mt.) | | | |
| Car | 1 | 13.75 | 1 | 13.75 | | | |
| Total Car | 1 | 13.75 | 1 | 13.75 | | | |
| Other Parking | - | - | - | 2.75 | | | |
| Total | | 13.75 | | 16.50 | | | |

Approval Condition

This Plan Sanction is issued subject to the following conditions:

1. Sanction is accorded for the Residential Building at 10, 7TH BLOCK KORAMANGALA, BANGALORE

a). Consist of 1Ground + 2 upper floors+ terrace floor only. 2. Sanction is accorded for Residential use only. The use of the building

shall not be deviated to any other use. 3.16.50 area reserved for car parking shall not be converted for any other purpose.

4. Development charges towards increasing the capacity of water supply, sanitary and power main has to be paid to BWSSB and BESCOM if any.

5. Necessary ducts for running telephone cables, cubicles at ground level for postal services & space for dumping garbage within the premises shall be provided.

6. The applicant shall INSURE all workmen involved in the construction work against any accident / untoward incidents arising during the time of construction.

7. The applicant shall not stock any building materials / debris on footpath or on roads or on drains. The debris shall be removed and transported to near by dumping yard.

8. The applicant shall maintain during construction such barricading as considered necessary to prevent dust, debris & other materials endangering the safety of people / structures etc. in & around the site.

9. The applicant shall plant at least two trees in the premises.

10.Permission shall be obtained from forest department for cutting trees before the commencement

11.License and approved plans shall be posted in a conspicuous place of the licensed premises. The building license and the copies of sanctioned plans with specifications shall be mounted on a frame and displayed and they shall be made available during inspections. 12.If any owner / builder contravenes the provisions of Building Bye-laws and rules in force, the

Architect / Engineer / Supervisor will be informed by the Authority in the first instance, warned in the second instance and cancel the registration if the same is repeated for the third time. 13. Technical personnel, applicant or owner as the case may be shall strictly adhere to the duties and responsibilities specified in Schedule - IV (Bye-law No. 3.6) under sub section IV-8 (e) to (k). 14. The building shall be constructed under the supervision of a registered structural engineer. 15.On completion of foundation or footings before erection of walls on the foundation and in the case of columnar structure before erecting the columns "COMMENCEMENT CERTIFICATE" shall be obtained.

16.Drinking water supplied by BWSSB should not be used for the construction activity of the building. 17. The applicant shall ensure that the Rain Water Harvesting Structures are provided & maintained in good repair for storage of water for non potable purposes or recharge of ground water at all times having a minimum total capacity mentioned in the Bye-law 32(a).

18.If any owner / builder contravenes the provisions of Building Bye-laws and rules in force, the authority will inform the same to the concerned registered Architect / Engineers / Supervisor in the first instance, warn in the second instance and cancel the registration of the professional if the same is repeated for the third time.

19. The Builder / Contractor / Professional responsible for supervision of work shall not shall not materially and structurally deviate the construction from the sanctioned plan, without previous approval of the authority. They shall explain to the owner s about the risk involved in contravention of the provisions of the Act, Rules, Bye-laws, Zoning Regulations, Standing Orders and Policy Orders of

20.In case of any false information, misrepresentation of facts, or pending court cases, the plan sanction is deemed cancelled.

Special Condition as per Labour Department of Government of Karnataka vide ADDENDUM (HosadaagiHoodike) Letter No. LD/95/LET/2013, dated: 01-04-2013:

Applicant / Builder / Owner / Contractor and the construction workers working in the construction site with the "Karnataka Building and Other Construction workers Welfare Board"should be strictly adhered to

2.The Applicant / Builder / Owner / Contractor should submit the Registration of establishment and list of construction workers engaged at the time of issue of Commencement Certificate. A copy of the same shall also be submitted to the concerned local Engineer in order to inspect the establishment and ensure the registration of establishment and workers working at construction site or work place. 3. The Applicant / Builder / Owner / Contractor shall also inform the changes if any of the list of workers engaged by him.

4.At any point of time No Applicant / Builder / Owner / Contractor shall engage a construction worker in his site or work place who is not registered with the "Karnataka Building and Other Construction

1.Accommodation shall be provided for setting up of schools for imparting education to the children o f construction workers in the labour camps / construction sites.

2.List of children of workers shall be furnished by the builder / contractor to the Labour Department which is mandatory.

3. Employment of child labour in the construction activities strictly prohibited. 4. Obtaining NOC from the Labour Department before commencing the construction work is a must. 5.BBMP will not be responsible for any dispute that may arise in respect of property in question.

6.In case if the documents submitted in respect of property in question is found to be false or fabricated, the plan sanctioned stands cancelled automatically and legal action will be initiated. 7. THE OWNER / BUILDER SHOULD ENSURE THE REQUIRED SAFETY MEASURES WHILE EXCAVATION FOR BASEMENT/FOUNDATION AND CONSTRUCTING THE BASEMENT/ FOUNDATION/STILT AND UPPER FLOORS WITH REGARD TO THE STABILITY OF THE

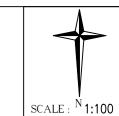
STRUCTURE, SAFETY OF THE NEIGHBOURS AND CONSTRUCTION LABOURERS. OWNER/BUILDER WILL BE HELD RESPONSIBLE FOR ANY LAPSES IN THIS REGARD.

> The plans are approved in accordance with the acceptance for approval by the Assistant Director of town planning (SOUTH) on date: 05/08/02020 vide lp number: BBMP/AD.COM./SUT/0575/20-21 to terms and conditions laid down along with this building plan approval.

This approval of Building plan/ Modified plan is valid for two years from the date of issue of plan and building licence by the competent authority.

ASSISTANT DIRECTOR OF TOWN PLANNING (SOUTH

BHRUHAT BENGALURU MAHANAGARA PALIKE



| | | 11100 | | | |
|---|---|----------|--|--|--|
| AREA STATEMENT (BBMP) | VERSION NO.: 1.0.15 | | | | |
| | VERSION DATE: 08/09/2020 | | | | |
| PROJECT DETAIL: | | | | | |
| Authority: BBMP | Plot Use: Residential | | | | |
| Inward_No: BBMP/Ad.Com./SUT/0575/20-21 | Plot SubUse: Residential | | | | |
| Application Type: Suvarna Parvangi | Land Use Zone: Residential (Main) | | | | |
| Proposal Type: Building Permission | Plot/Sub Plot No.: 10 | | | | |
| Nature of Sanction: ADDITION OR EXTENSION | Khata No. (As per Khata Extract): 10 | | | | |
| Location: RING-II | PID No. (As per Khata Extract): 67-7-10. | | | | |
| Building Line Specified as per Z.R: NA | Locality / Street of the property: 7TH BLOCK KORAL BANGALORE. | MANGALA, | | | |
| Zone: South | | | | | |
| Ward: Ward-147 | | | | | |
| Planning District: 208-Koramangala | | | | | |
| AREA DETAILS: | | SQ.MT. | | | |
| AREA OF PLOT (Minimum) | (A) | 111.42 | | | |
| NET AREA OF PLOT | (A-Deductions) | 111.42 | | | |
| COVERAGE CHECK | · | | | | |
| Permissible Coverage area (75.00 | %) | 83.56 | | | |
| Proposed Coverage Area (61.23 % |) | 68.22 | | | |
| Achieved Net coverage area (61.2 | 3 %) | 68.22 | | | |
| Balance coverage area left (13.77 | %) | 15.34 | | | |
| FAR CHECK | ' | | | | |
| Permissible F.A.R. as per zoning re | egulation 2015 (1.75) | 194.98 | | | |
| Additional F.A.R within Ring I and I | II (for amalgamated plot -) | 0.00 | | | |
| Allowable TDR Area (60% of Perm | .FAR) | 0.00 | | | |
| Premium FAR for Plot within Impac | t Zone (-) | 0.00 | | | |
| Total Perm. FAR area (1.75) | | 194.98 | | | |
| Residential FAR | | 60.39 | | | |
| Existing Residential FAR(| | 104.28 | | | |
| Proposed FAR Area | | 164.67 | | | |
| Achieved Net FAR Area (1.48) | | 164.67 | | | |
| Balance FAR Area (0.27) | | 30.31 | | | |
| BUILT UP AREA CHECK | | | | | |
| Proposed BuiltUp Area | | 97.52 | | | |
| Existing BUA Area | | 119.94 | | | |
| Achieved BuiltUp Area | | 217.46 | | | |
| | | | | | |

Approval Date: 10/05/2020 6:22:22 PM

Color Notes

COLOR INDEX

PLOT BOUNDARY ABUTTING ROAD PROPOSED WORK (COVERAGE AREA) EXISTING (To be retained)


EXISTING (To be demolished)

OWNER / GPA HOLDER'S SIGNATURE OWNER'S ADDRESS WITH ID NUMBER & CONTACT NUMBER:

M.SOMASUNDARAM



ARCHITECT/ENGINEER/SUPERVISOR 'S SIGNATURE LAKSHMIKANTHA S NO 58, 2ND CROSS, KATHRIGUPPA, BENGALURU BCC/BL-3.6/E-4424/2018-19



PROJECT TITLE

PLAN SHOWING THE ADDITIONS & ALTERATIONS TO EXISTING GROUND & FIRST FLOOR & PRPOSED SECOND FLOOR RESIDENTIAL BUILDING ON PROPERTY NO: 10, 7TH BLOCK KORAMANGALA, BANGALORE. WARD NO 147(OLD NO 67), PID NO: 67-7-10.

DRAWING_TITLE

SHEET NO: 1